

NEWSLETTER

The Voice of the Tri-County Regional Planning Commission since 1970

Change Is Inevitable; Our Approaches Should Change With It

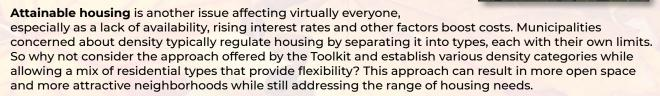
From Executive Director Steve Deck, AICP

Times change, issues change and practices change, but far too often the way we plan and regulate these changes stays the same. So as we wind down 2023 and get ready to begin a new year, this is a good time to rethink the way we address many of the key planning issues we face.

Recognized by the Boroughs Association, Township Supervisors Association, County Commissioners Association, municipal solicitors and others, TCRPC's online Planning Toolkit offers new ways to look at these topics. Below are some of its highlights worth considering.

While many municipalities face challenges from warehouse and distribution center development, most zoning ordinances where it's occurring haven't changed since warehouses became more common 50 years ago. The Toolkit contains a fact sheet on Managing Warehouses and Distribution Centers, with links to many resources on the topic. One resource is a model zoning ordinance containing conditions that can be considered as special-exception or conditional-use criteria to address traffic, safety and other concerns, even when warehouses are proposed on local roads.

Solar facilities are also becoming common in our region, yet relatively few municipalities address or regulate them according to current standards and legislation. The solar facilities fact sheet in the Toolkit is the result of extensive research on the issue, and its model ordinance provisions were developed by reviewing related ordinances across Pennsylvania.



As for **parking ordinances**, it's obvious that requirements for offices, brick-and-mortar retail stores and restaurants with drive-thru services have changed significantly. Yet most parking ordinances were based on limited data well before these changes happened. For example, large parking lots with many unused spaces are now viewed as undesirable for many reasons, including excess stormwater and regulatory and flooding implications. The Toolkit's approach to parking maximums was based in part on drone imagery TCRPC undertook to determine the region's actual parking demand for offices, retail and restaurants at peak times of the day and year. Our model ordinance offers a much better way to manage parking while reducing stormwater and the other effects of excessive parking allocations.

The issues I've identified here are just a few examples of fresh thinking on the planning topics we all face currently. I highly recommend exploring our **Planning Toolkit** and reaching out to your Local Planning Assistance representative from TCRPC to see how it might improve your planning on, and regulation of, the issues you're dealing with at the municipal level.

IN THIS ISSUE...

- 2 Submissions Now Open for 2024 Dauphin County Premier Project Awards
- 4 Sponsor TCRPC in 2024
- 6 Take Our "Safe Streets for All" Action Plan Survey
- 6 Help Us Create the Region's Active Transportation Plan
- 8 New Additions to SusqueCycle Bike Share
- 8 TCRPC Regional Crash App Updated With 2022 Data From PennDOT
- 10 Perry County Planning Update
- 12 Work Continues on Water Resource Enhancement Program
- 13 Conservancy's Buffer Stewardship Program Aims to Protect Swatara Creek


Submissions Now Open for 2024 Dauphin County Premier Project Awards!

Entry Deadline October 31

Our NEW & IMPROVED awards program acknowledges and encourages planning excellence in Dauphin County, recognizing projects that meet our community, environmental and economic goals.

Individuals, organizations, municipalities, public authorities, developers and public/private partnerships may submit applications for plans, studies and projects

- -- completed in Dauphin County between 2021-2023
- -- in which they were principally involved in design, development or implementation.





SUBMIT YOUR PROJECT NOW!

And save the date for the Awards Luncheon on Leap Day: **Thursday, February 29, 11:30 AM - 1:30 PM** at the National Civil War Museum, 1 Lincoln Circle at Reservoir Park, Harrisburg

Submissions will be accepted through October 31.

For complete rules and to submit your entry, click here.

For more information, email <u>Jerry Duke</u> or call (717) 234-2639.



Troy Truax, AICP | Director of Planning
Troy.Truax@mbakerintl.com | (717) 213-6241

Brian Funkhouser, AICP | Senior Planner Brian.Funkhouser@mbakerintl.com | (717) 213-6236

www.MBAKERINTL.com

Michael Baker

INTERNATIONAL

- Transportation Planning & Engineering
- Planning & Urban Design
- Traffic Engineering & Design
- Municipal & Civil Engineering
- Public Engagement
- Stormwater Management
- Emergency Management
- Environmental
- Architecture
- Rail & Transit
- Telecom & Utilities
- Geospatial Technologies
- Air Quality Monitoring
- Aviation

YOUR PARTNER. **CREATING** THE FUTURE.

Planning Smart, Healthy, Resilient, and Sustainable Spaces for Everyone.





SPONSOR TCRPC IN 2024

Your Support Makes Our Programs Possible!

Tri-County Regional Planning Commission is once again offering a number of promotional opportunities and benefits for its sponsors in 2024!

Our 2024 Sponsorships allow your organization to support ALL of our events and publications throughout the entire year, including:

- Our ANNUAL LUNCHEON, a great opportunity for elected leaders, municipal officials, planners, developers, engineers and others to dine together, network and discuss the region's future.
- Our EDUCATION & TRAINING programs, offering multiple ways to expand your knowledge and earn professional continuing education credits.
- Our free quarterly TCRPC
 NEWSLETTER, with a readership
 of nearly 3,000, including local
 and state government officials,
 municipal staff, planning
 commissioners, engineers,
 architects, builders, consultants,



educators, nonprofits, activists and many more. It features news and updates about all of our diverse projects, education and training programs, upcoming events and everything else we're up to.



We're always on the lookout for new outreach opportunities, of course, so if any come up in 2024, your organization will be included in all promotional materials and event participation.

If you click on the brochure image above or at left, you can read about the sponsorship levels that are available to you, as well as the benefits that you'll receive thanks to your generosity.

To take advantage of these opportunities and support TCRPC's mission in 2024, including our various promotional efforts, please visit www.tcrpc-pa.org/sponsorships and submit your sponsorship form soon!

Thanks!

Stronger When We Work Together!



Working, living, and volunteering in the great communities we serve.

ENGINEERING | PLANNING | INFRASTRUCTURE SOLUTIONS WWW.HRG-INC.COM







Your Input Needed! Take Our "Safe Streets for All" Action Plan Survey

By Ben Warner, Planner



We need your input! As part of our Safe Streets for All (SS4A) program, HATS has launched a public survey on transportation safety concerns in the region.

We're looking for feedback on things like driver safety, bicyclist and pedestrian safety, problem intersections and roads, ideas to make our roads safer and much more.

Your input will help us to determine priorities and shape a Safety Action Plan for the region. So please <u>click here</u> to take the survey.

For questions about the survey or SS4A, email Ben Warner or call (717) 234-2639.

Help Us Create the Region's Active Transportation Plan

By Andrew Bomberger, Transportation Planning Coordinator

As cities and communities strive to create more sustainable and livable environments, active transportation has emerged as a key component of this effort.

It includes modes such as walking, cycling and other non-motorized forms of travel.

The benefits of walking and cycling are no surprise, making them an obvious choice for active transportation plans:

- Improved health, with reduced risk of chronic disease and better mental well-being:
- Reduced pollution, with less dependence on cars, thereby reducing air pollution and greenhouse gas emissions;
- Supporting local economies, since pedestrian and cyclist streets tend to attract more visitors and business for local shops and restaurants;
- Fostering community, because an active transportation infrastructure can create more social interaction and help build stronger, closer towns and neighborhoods.

Because local residents have firsthand knowledge of their neighborhoods and can offer valuable insight into safety concerns, preferred routes and potential barriers, HATS is asking the public to participate in creating our Regional Active Transportation Plan.

You can help by attending regional events, promoting public surveys, and by using our online wiki mapping tool.

To participate, click here.

Our next public event will be at the Pine Grove Furnace Festival on October 21-22.

For more information, please email Andrew Bomberger or call (717) 234-2639.









www.gibson-thomas.com






Water Wastewater **Bridge & Highway** Civil & Municipal





Committed to QUALITY and Client SATISFACTION since 1916



3552 Gettysburg Road | Suite 201 | Camp Hill, PA 17011 717-612-9880

New Additions to SusqueCycle Bike Share

By Andrew Bomberger, Transportation Planning Coordinator

Earlier this summer, the region's SusqueCycle Bike Share added three new station locations:

- Bethesda Mission on Reily Street in Harrisburg;
- Tri-County Community Action on Derry Street in Harrisburg;
- and at the intersection of Main and Hanover Streets in Hummelstown (see photo).

As an added benefit for our Hummelstown location, SusqueCycle users can begin and end trips using Hershey Bikes racks and bikes.



As both Bike Share systems continue to evolve, look for more connections between the two, facilitating easy and convenient car-free travel between the two communities.

In addition to the new rack locations, the SusqueCycle rack at the Harrisburg Transportation Center has a new home. You'll now find the rack conveniently located along Market Street, right next to the newly constructed CAT bus shelters.



More information, including how to join and sponsorship opportunities, is available at <u>SusqueCycle.org</u>.

TCRPC Regional Crash App Updated With 2022 Data From PennDOT

By Ben Warner, Planner

PennDOT released its 2022 crash data on their Pennsylvania Crash Information Tool this fall.

This data was then incorporated into <u>TCRPC's</u> <u>Regional Safety Web Application</u>.

The crash app now displays 2018-2022 crash data as well as some new features.

The big addition for 2022 includes a new municipality toggle, which allows local officials to look at crashes only within their respective communities.

Other new and improved features include added filtering capabilities and a more user-friendly popup menu to better display crash characteristics.

For questions about the safety app, email **Ben Warner** or call (717) 234-2639.



Follow Our Social Media for News & Updates About Future Events & Classes





Detail Matters Creekview Road Interchange **Cumberland County**





Larson Design Group is an award-winning, employeeowned Architecture, Engineering, Planning, and Consulting firm that is excited to partner with the Tri-County Regional Planning Commission.

Our dedicated transportation experts have hundreds of years of combined experience delivering expertise, quality, and innovation to support all sizes of transportation projects including:

Traffic Planning & Engineering | Highway Engineering Bridge Engineering | Bridge Safety Inspection **Construction Inspection Services**

larsondesigngroup.com/services/transportation

Perry County Planning Update

By Jason Finnerty, Perry County Planning Coordinator

Picture Perry Snapshot

Perry County continues to implement its Picture Perry Comprehensive Plan, assembling five work groups in September: Community Facilities and Utilities; Natural Resources and Recreation; Economic Development; Housing; and Transportation.

The workgroups have been reviewing their goals and objectives, the overall comprehensive plan, and the process for moving forward, including project prioritization and recommendation for county and municipal consideration. The plan will remain fluid, allowing new projects to be submitted and integrated as we move forward.

Also, updates to the <u>Picture Perry website</u> are ongoing, including workgroup agendas and reports.

Twenty-three local governments are currently partnering on Picture Perry, including the county, all nine boroughs and 13 townships.



Perry County Planning Commission Member Vacancy

The Perry County Planning Commission (PCPC) is currently seeking a new member. The seat became vacant after Dana Cotton's resignation in August.

The remainder of the four-year term will run through December 31, 2025. To be considered, interested county residents are asked to email a resume to pcpc@perryoc.org.

When the vacancy is filled, the remaining candidates will be kept on file should another seat become available.

We are grateful to Dana for her four years of service and wish her and her family the best.

Education & Outreach

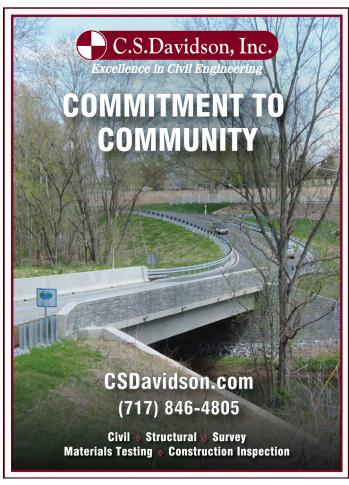
For what has become a yearly tradition, TCRPC staff presented a session at the Perry County Association of Township Officials' annual convention in September.


The workshop session at the county fairgrounds was well attended.


TCRPC Executive Director Steve Deck spoke on the HATS Active Transportation Plan, and Perry County Planning Coordinator Jason Finnerty shared information on the Picture Perry Comprehensive Plan.














Work Continues on Water Resource Enhancement Program

By Jerry Duke, Dauphin County Planning Coordinator

TCRPC continues to work with the Dauphin County Conservation District, county economic development staff and project engineer HRG to set the goals and create a work program for the county's Water Resource **Enhancement Program (WREP).**

WREP's purpose is to assist communities and save them money as they address a wide range of stormwater management, water quality and flooding issues.

The program is building on the success of its initial endeavor, the Conewago Creek Restoration Project. A watershed-based approach to fulfill MS4 requirements, the project's aim is to reduce local flooding and improve water quality in Londonderry Township. It also helped several municipalities in the watershed fulfill their MS4 requirements for sediment reduction. Highspire, Middletown and Steelton boroughs and Lower Swatara and Swatara townships were all able to participate at a cost-effective rate in this joint effort led by Londonderry Township.

Over the past several months, TCRPC has been working with the 15 municipalities now participating in WREP to further develop the program and set a path for the future. In the past year, the project team conducted interviews, created surveys and gathered project inventories to develop a draft project outline. Shared with communities, the outline included potential municipal cost-sharing formulas for 2024 and 2025. Participating municipalities reviewed and discussed the outline in group and individual meetings, and at the September advisory committee meeting, a consensus was reached on a future WREP program offering (see chart).

As planned, the program would offer three levels of services for participating municipalities. One would be for those seeking help to develop regional projects



focusing on flood protection. Another would examine flood protection and MS4 projects. The third level, and most comprehensive, would include the previous two levels and add assistance with public outreach, MS4 administrative support, and public works training and mock audits.

Municipalities will be able to postpone a decision to participate in 2023 until the new MS4 permits are released.

The program will be finalized in the next few months with anticipated approval by the Dauphin County Commissioners and the municipalities' formal decision to participate.

Future outreach will encourage non-participating municipalities to join WREP in the hope of reaching maximum involvement. The greater the number of municipalities enrolled, the higher the savings for everyone.

For more information, email Jerry Duke or call (717) 234-

WREP PARTICIPATION (2024-2025)

SERVICE LEVEL A - REGIONAL PROJECTS FOR **FLOOD REDUCTION**

Scope items:

Preliminary Project Scoping/Grant Procurement and Administration

Priority Project Study (Flood Mitigation/BMP Retrofit)

Database Development/Prospective BMP Mapping

Existing BMP Mapping

SERVICE LEVEL B - REGIONAL PROJECTS FOR **FLOOD REDUCTION** & MS4 CREDIT

 Service Level A + Scope items:

Regional Pollution Reduction Planning

Engineering/Legal Counsel

TABLE DECISION

- \$500 for 2024
- Participate in Advisory Committee meetings

SERVICE LEVEL C - FULL PROGRAM

Service Levels A + B + Scope items =

MS4 Coordinator Facilitated Meetups

Public Education & Outreach

Public Relations/Outreach

Public Works Training/ Mock Audits



Manada Conservancy's Buffer Stewardship Program Aims to Protect & **Enhance Swatara Creek**

Bv Alexa Korber. Planner

As outdoor recreation, water quality, stormwater management and environmental health become more important to planners across Pennsylvania, those of us in Dauphin County have looked for ways to preserve and enhance one of our premier waterways: the Swatara Creek.

The creek, locally referred to as the "Swattie," is a 72mile stream that stretches from its headwaters in the Appalachian Mountains in Schuvlkill County to the confluence of the Susquehanna River at Middletown Borough in Dauphin County.

Its watershed covers 571 square miles over four counties: Schuylkill, Berks, Lebanon and Dauphin.



Manada Conservancy, a land trust organization based in Hummelstown, has been actively working to establish a greenway (natural corridor) along the Swatara Creek. Establishing healthy streamside buffers will provide mutual benefits of habitat improvement, flooding control and stormwater control.

The Conservancy is looking to partner with businesses, municipalities and interested individuals to work with them in a buffer stewardship program that would plant and maintain vegetative buffers in areas along the creek.

> Londonderry Township in southern Dauphin County has already taken up that call. The municipality's buffer stewardship proposal involves establishing schedules for spring and fall mowing, herbicide application, tube monitoring and volunteer information for quarterly maintenance and re-plantings.

Ideally, the Conservancy would also like to place signage at the buffer location that highlights the partnership and the program.

As of today, Manada Conservancy has committed to maintain nine acres of land in the township.

For more information abut the buffer stewardship program and the Swatara Greenway, please visit **Swatara Greenway**.

Manada Conservancy was the beneficiary of online mapping tools that showcase the Swatara Creek and its economic value as a Green Ribbon Landscape. We invite you to explore the watershed through these new interactive tools by visiting A Green Ribbon Landscape.

If you would like to volunteer with the Conservancy, please email **Shawn** Jacobs.



MANADA CONSERVANCY





REQUEST A PLANNING CONSISTENCY LETTER

Many grant/funding programs require applicants to submit a letter from their local, county or regional planning agency to confirm that a project is consistent with local plans. <u>Click here</u> to request a planning consistency letter, or call the TCRPC office at 717-234-2639 for more information. You may also email us at <u>planning@tcrpc-pa.org</u>.



TCRPC Staff

Steve Deck, AICP Executive Director sdeck@tcrpc-pa.org

Diane Myers-Krug, AICP
Associate Director
<u>dkrug@tcrpc-pa.org</u>

Ana Avila-Tinoco Administrative Assistant aavila-tinoco@tcrpc-pa.org

Andrew Bomberger, AICP
Transportation Planning
Coordinator
abomberger@tcrpc-pa.org

Karen Dixon
Transportation & Community
Planner
kdixon@tcrpc-pa.org

Jerry Duke, AICP
Dauphin County
Planning Coordinator
gduke@tcrpc-pa.org

Jason Finnerty
Perry County
Planning Coordinator
jfinnerty@tcrpc-pa.org

Timothy Jones
HPMS Coordinator/
GIS Technician
tjones@tcrpc-pa.org

Alexa Korber
Planner
akorber@tcrpc-pa.org

Larry Portzline, APR
Communications Coordinator
lportzline@tcrpc-pa.org

Tanner Stroup
Transportation & Community
Planner
tstroup@tcrpc-pa.org

Benjamin Warner
Planner
bwarner@tcrpc-pa.org

THE TCPRC PLANNING TOOLKIT:

A Valuable Resource for Municipalities Around the Region & State

TCRPC's online

Planning Toolkit

provides local

governments and
the public about
a wide variety
of techniques
and policies that
promote upto-date Smart

Growth principles.

The site features fact sheets and model ordinances

Planning Toolkit

Tri-County Rejonal Planning Commission provides municipalities and the public with this toolkit which offers a wide variety of techniques and policies that promote Smart Growth principles. Each topic provides basic information along with resources on local, regional, and state-wide levels. The toolkit also provides model ordinances for the region.

Click below to explore planning topics

on numerous topics that you can download to help your community address planning-level issues in consistent and effective ways.

VISIT THE TOOLKIT SOON!

T C R P C R E G I O N A L PLANNING COMMISSION

Tri-County Regional Planning Commission

112 Market Street, 2nd Floor, Harrisburg, PA 17101-2015 (717) 234-2639

PUBLIC INFORMATION & PARTICIPATION

This newsletter is a primary means, other than such items as may be published on the TCRPC website or broadcast by the general media, by which information concerning the Regional and Transportation Planning programs is made available to the citizens and public of the Tri-County Region. It is distributed four times a year and has a circulation of over 2,000. The meetings of the Regional Planning Commission and the Harrisburg Area Transportation Study are open to the public. Persons who wish to receive issues of this newsletter, obtain other information or comment about the planning programs should email planning@tcrpc-pa.org.

www.tcrpc-pa.org

The preparation and distribution of the TCRPC Newsletter is financed in part by grants from the U.S. Department of Transportation, the Pennsylvania Department of Transportation, and Dauphin and Perry counties.



Dauphin County Veterans Memorial Building, Home of TCRPC