Origin	estination			
Walk 0.4 miles CAT/Bus CAT/Bus	Trip Diary Mode Time Distance			
1.5 miles	Walk	7 min	0.4 miles	
	– Bus – Walk	10 min 9 min	1.5 miles 0.5 miles	
	Total	26 min	2.4 miles	
O-D Study Results				

Tri-County Regional Planning Commission

YOU told us about YOUR trip!

Our survey received....

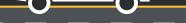
881 respondents 2,103 trips

What was the O-D study?

O-D stands for origin and destination. We wanted to better understand where people are coming from and going to, to provide our planners a better picture of how transportation resourses are being used. This was the first survey of its kind done by TCRPC. We collected responses from November 4th to January 31st.

Thank you to the participants!

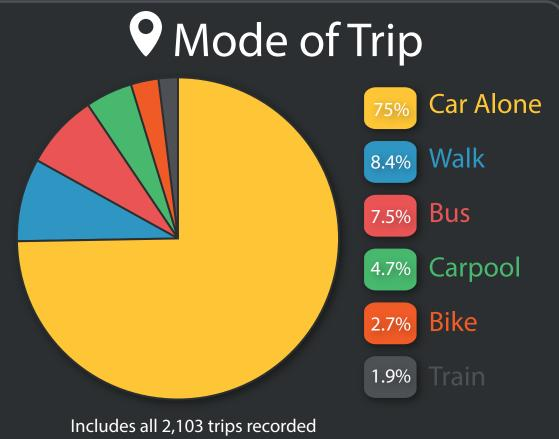




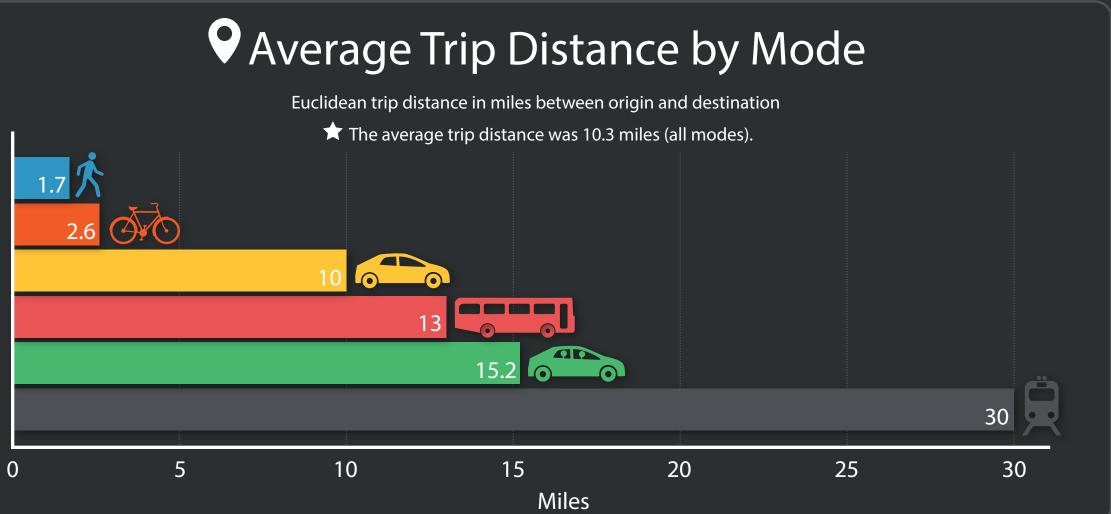
How will the data be used?

The results will become part of our travel demand model, which will estimate how many car and transit trips are being made and which road segments are being used during these trips.

How do we get there?

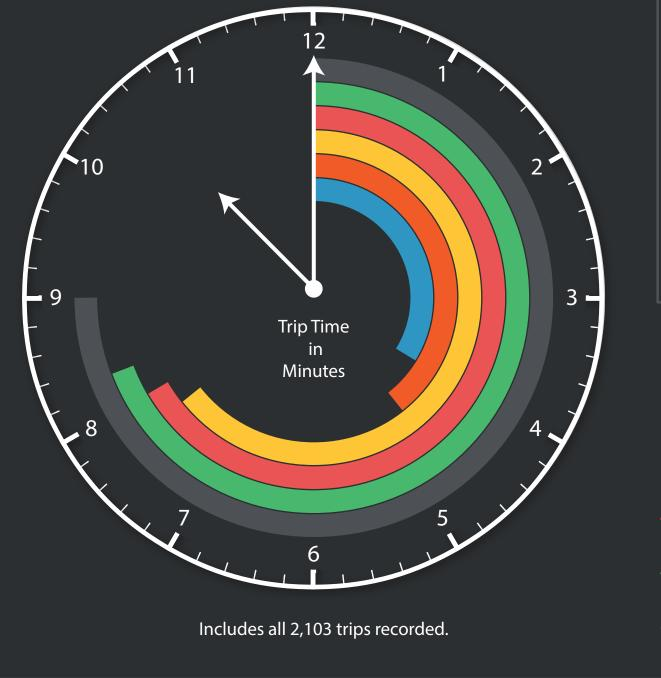


How far do we go?



How long does it take?

• Average Trip Time by Mode



How will this data help?

As TCRPC updates its Regional Transportation Plan, this information will give planners a better understanding of travel behaviors among commuters and reveal how different transportation systems are being used.



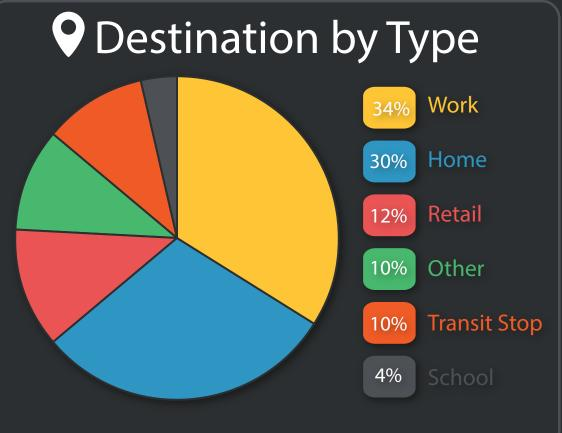


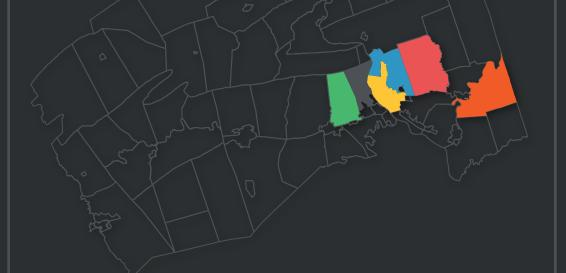
Where do we go?



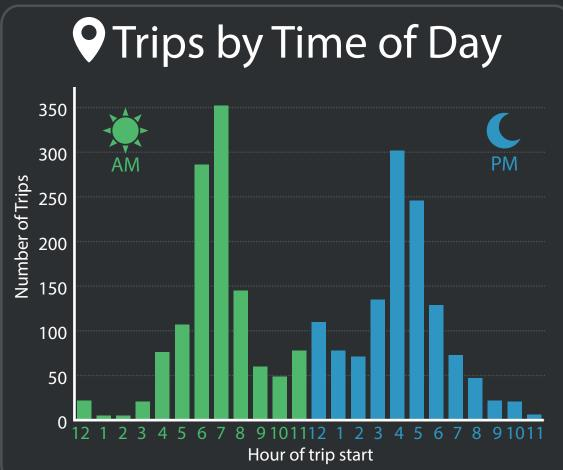
Top 6 destination municipalities of 2,103 trips

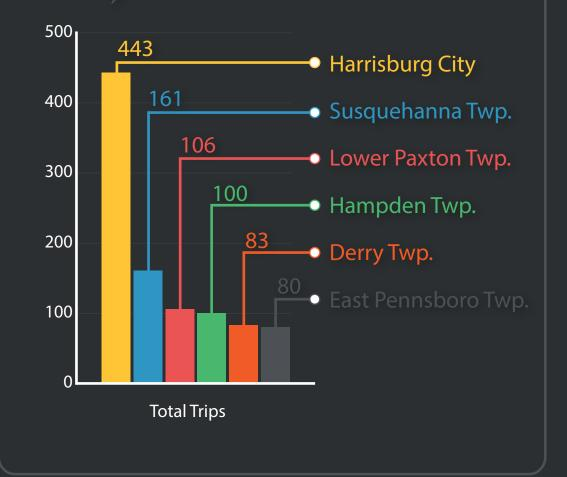
Why do we go?





When do we go?





Data Source: TCRPC OD Study 2013-14

Tri-County Regional Planning Commission